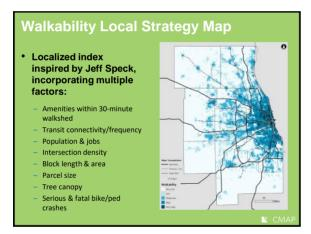
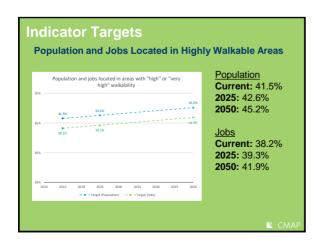
# Walkability: Local Strategy Map and Indicator Bicycle and Pedestrian Task Force September 26, 2018 Noel Peterson, Senior Analyst, CMAP





# **Indicator Changes Since Draft Plan**

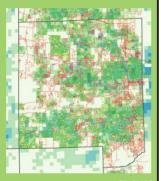
- Updated layer with injuries and tree canopy cover
- Refocus from "moderately" to "highly" walkable





# **Future Improvements**

- CMAP sidewalk inventory was not finished in time for inclusion, but will be incorporated in the future
- Completed portion tracks well with current index
  - Red = no sidewalks
  - Yellow = sidewalk (one side)
  - Green = sidewalks (both sides)



## **Get the Data!**

datahub.cmap.illinois.gov/dataset/ on-to-2050-layer-walkability

### **Questions?**

Noel Peterson
Senior Analyst, CMAP
npeterson@cmap.illinois.gov
312.386.8679

CMAI