
# Land Use & Housing Committee:

**Potential LTA Projects for FY21** 

March 3, 2020




### Call for Projects Overview

Continued partnership with RTA

82 applications from 71 applicants

Internal and External evaluation identified 28 applications with highest potential

January – March: external feedback on "Round 2"



#### **Areas of Assessment**

#### Eligibility:

- ON TO 2050 conflict
- Program assistance

#### Evaluation:

- ON TO 2050 alignment
- Agency priority alignment
- Stakeholder impact
- Innovation
- Implementation potential

#### Resource Distribution:

- Community need
- Regional geography



# Topic diversity and Project mix

Traditional Projects
Equity
Housing diversity
Accessibility
Safety
Climate Change
Transportation



### **Potential Project Types**

Comprehensive Plans

Neighborhood / Corridor Plans

Transportation

Leadership Development

Research and Innovation

**Environmental Resilience** 

Civic Coordination

Land Use Ordinances

Planning Priorities

Housing Plans




## **Next Steps**

#### **Round Two Evaluation:**

 Solicit feedback from Committees, Task Forces, and IDOT

#### Resource Allocations:

- Work with applicants on project charters for round two list – identify staffing and funding needs
- Refine the list based on staffing and funding resources



## Approvals

Jan/Feb/Mar: Working committees,

**IDOT** 

March 11:

Meeting packets posted on March 4

Coordinating Committee

**CMAP Board** 

**UWP Committee** 

March 12: **MPO Policy** Committee


**CMAP Board approval** April 8:



CMAP

www.cmap.illinois.gov/programs/LTA

Tony Manno 312.386.8606 tmanno@cmap.lllinois.gov



# **Potential Projects**



### **Transportation**



City of Chicago / Pilsenparking study

**Active Transportation Alliance –** regional sidewalk prioritized investment action plan

Village of Flossmoor – local road safety plan













Research and Innovation

City of Chicago / CDOT – livable streets guidebook

Metropolitan Mayors Caucus – electric vehicle infrastructure/policy guidebook

Village of Midlothian – stormwater management fee feasibility

Village of Shorewood – impact fee assessment



## **Comprehensive Plans**

City of Country Club Hills – comprehensive plan

Village of Dolton – comprehensive plan

City of Hickory Hills – comprehensive plan


City of McHenry – comprehensive plan

Village of Mokena – comprehensive plan

Village of Morton Grove – comprehensive plan

Village of Sugar Grove – comprehensive plan

MWRD's Stormwater Master Planning Program – comprehensive plan




# Neighborhood & Corridor Plans

City of Chicago / Avondale – neighborhood plan

City of Chicago / Hegewisch – neighborhood plan

**DuPage County / Village of Lombard** – corridor plan



# Leadership Development

**BACOG** – stakeholder engagement and workshops

City of Berwyn – capital improvement planning, implementation assistance

Will County – implementation assistance in the Fairmont neighborhood



### **Environmental Resilience**



Village of Niles – green infrastructure master planning





Village of Richton Park – sustainability planning










### **Civic Coordination**

City of Chicago DPD – community engagement plan

City of Evanston – community engagement plan



#### Other

#### **Land Use Ordinances**

Waukegan – Unified Development Ordinance

#### Planning Priorities

Village of Phoenix – planning priorities report

#### **Housing Plans**

Livable Communities for All Ages action plans

