Lakewood

2019 municipal emissions summary

This local emissions summary was developed as part of the 2019 greenhouse gas emissions inventory for northeastern Illinois. The summary is not an exhaustive inventory but captures greenhouse gas emissions from most major sources. It is intended to help decision makers understand key emissions sources and provide communities with the information needed to begin developing emissions reduction plans. For more details on the methods and data sources used to prepare the summary, please refer to the local emissions summaries methodology.

Community characteristics

Population	4,283
Jobs (full- and part-time)	209
Median household income	\$144,240
Share of owner-occupied housing units	96%
Land area (acres)	3,229
Tree coverage*	23%
Impervious surfaces*	16%
Greenest region compact member	Yes

^{*}percent of land area

Emissions summary

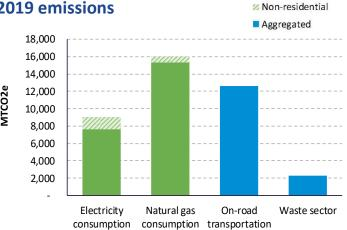


2019 emissions summary (MTCO₂e)

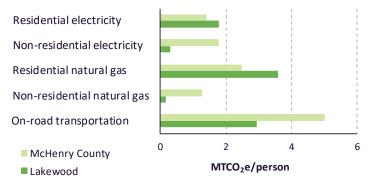
Residential electricity	7,673
Non-residential electricity	1,339
Residential natural gas	15,319
Non-residential natural gas	679
On-road transportation	12,620
Waste sector	2,266

MTCO₂e = metric tons of carbon dioxide equivalent

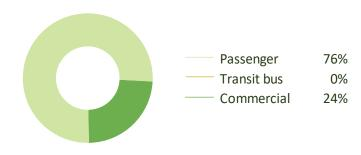
2019 emissions



2019 per capita emissions



On-road transportation emissions breakout



Residential

Energy characteristics



2019 energy consumption

Residential electricity (kWh)	19,722,226
Non-residential electricity (kWh)	3,442,021
Residential natural gas (MMBtu)	288,420
Non-residential natural gas (MMBtu)	12,786

kWh = kilowatt hours; MMBtu = million British thermal unit

Renewable energy information

Solar potential (megawatts)	NA
SolSmart designation	NA

Data not available for all municipalities

2019 per capita energy consumption

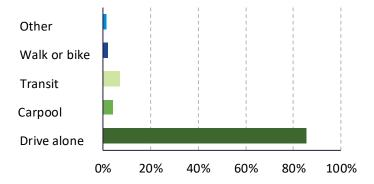
	Lakewood	McHenry County	CMAP Region
Residential electricity (kWh/person)	4,605	3,647	2,844
Non-residential electricity (kWh/person)	804	4,575	7,279
Residential natural gas (MMBtu/person)	67	47	38
Non-residential natural gas (MMBtu/person)	3	24	38

kWh = kilowatt hours; MMBtu = million British thermal unit

Transportation characteristics



Mode of travel to work



Electric vehicle information

Electric vehicles	5
Public charging stations: level 2	0
Public charging stations: DC fast	0
Public charging stations: total	0

Transportation details

	Lakewood	McHenry County	CMAP Region
Vehicles per household	2.2	2.8	2.0
Electric vehicles (% of passenger vehicles)	0.1%	0.1%	0.2%
Share of residents with at least moderate walkability	0%	16%	64%
Share of residents with at least moderate transit access	0%	17%	74%
Residential vehicle miles traveled (per household)	NA	23,593	17,165

Data are not available for all municipalities

