

CMAQ, CRP, TAP-L, & STP Shared Fund Call for Projects

Completing your eTIP application



















January 2023

Training overview

Accessing the Call for Projects in eTIP

Starting a new application vs. continuing an "In Progress" application

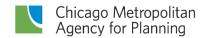
Completing the eTIP application form



Overview, cont'd

Mapping and attaching documents

Submitting for TIP programmer review





Accessing the Call for Projects in eTIP



https://etip.cmap.illinois.gov/secure

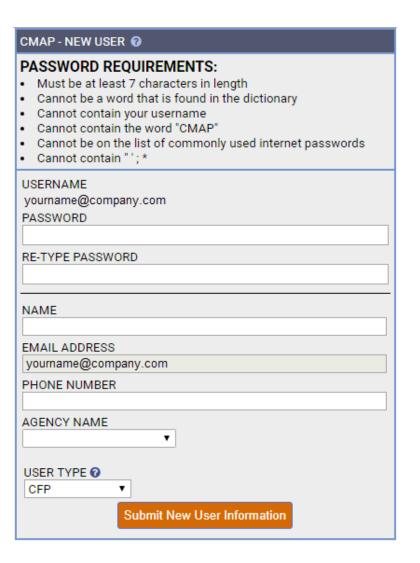


Local sponsors: select your council as the Agency Name

Completing applications for multiple sponsors?

Select "Not Available/Other" as the Agency Name – email CMAP staff

All sponsors: select CFP as the User Type





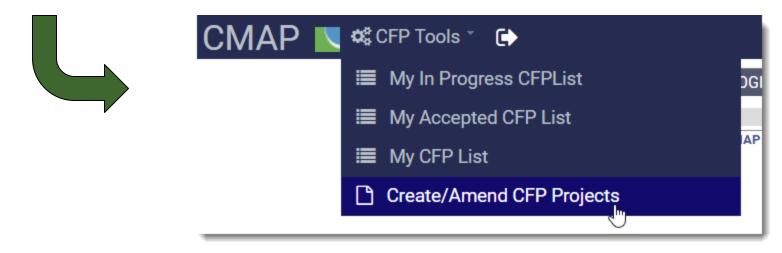


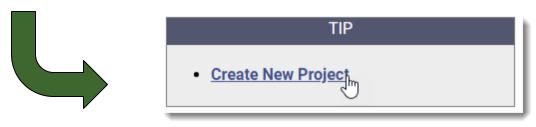
Starting a new project or finding an "In Progress" project



New Projects







In Progress Projects



Click ID to open project



Cannot change project if status is "Save As Final" – contact your PL/TIP programmer to unlock





Completing the eTIP application form





				Upload Project Documents
ADDING A NEW PROJECT				
Administrative Area				
CALL FOR PROJECTS MODEL CURRENT 20-21 CFP 2020-2024 ▼	STATUS EXEMPT STATUS	CONFORMITY STATUS CO	NFORMITY DATE	
Project Information				
PROJECT TITLE Spell Check				
				/
PROJECT DESCRIPTION Spell Check				
				4
PRELIMINARY ENGINEERING STATUS	PHASE 2 ENGINEERING	G IS COMPLETE?	PROJECT REQUIRES RIGHT OF WAY Yes No	IF YES, HAS OF WAY BEEN ACQUIRED?
PROJECT TYPE	WORK TYPE			MAJOR IMP GROUP
	Please click here to select.			¥
LEAD AGENCY (Programming Lead)	COUNTY	MUNICIPALITY		
	¥	MONION ALTT	¥	
	EMAIL	COMPANY NAME	SPONSOR AGENCY	
APPLICANT CONTACT PHONE (10-DIGIT)	EMAIL	COMPANY NAME	Kane/Kendall Council	•
SPONSOR SAM CAGE CODE SPONSOR GATA F	REG NUMBER			
* MAP LINK WILL APPEAR AFTER YOU CLICK SA	4VE			
SYSTEM NEAREST CROSS STREE	ET IS MODELING?			
· ·				
[ADD NEW LOCATION]				,
OTHER PROJECT LOCATION INFORMATION				
Proposed Funding Information (\$0)				Prior Fund(s) Funding History 🔇
FFY (COTAGET) FUND TYPE	ENG I ENG I	II ROW CON	CE TOTAL	ritor tana(3) Tanang ristory
· ·	T		\$0	
T	•		\$0	
GRAND TO		\$0 \$0	\$0 \$0 \$0	
ESTIMATED TOTAL PROJECT COST IS EQUAL	L TO TOTAL PROGRAMMED \$	3		\$0
Schedule Info				
CURRENT IMPLEMENTATION STATUS	OPEN TO TRAFFI	IC		
	T	•		
TARGET FEDERAL AUTHORIZATIONS AND CONS	STRUCTION LETTING (MONT ENGIL ROW	(TH/YEAR) CON/CE	SEGMENT	
MTH/QTR YEAR MTH/Q	TR YEAR MTH/QTR YEAR			
SCHEDULED START V V	T T T	T T	▼ X	
[ADD NEW SCHEDULE]				
Project Questions				
Project is split from another project. The TIP				
Project is a combination of multiple projects				
Project is related to another project(s). The				
Includes an ITS component? Estimated total				
 Includes elements to specifically address the 	e movement of freight? Estin	nated total cost		
Project is identified in a Pavement Managem		gency and date of adoption o	f that plan are	
□ Project may influence HIGHWAY SAFETY pe				
Project may influence TRANSIT SAFETY per				
□ Project may influence TRANSIT ASSET CON □ Project may influence PAVEMENT CONDITION				
Project may influence BRIDGE CONDITION p				
Project may influence TRAVEL RELIABILITY/		argets		
Project may influence NON-SOV TRAVEL per				
 Project may influence EMISSIONS REDUCTION None of the questions above apply to this properties. 				
	oject			
Change Reason				
NEW PROJECT.				
NARRATIVE - GUIDANCE_Spell Check				
				<i>\</i>
NARRATIVE (AUTOMATE)				
		Save As Final Up	load Project Documents	
CONTACT CMAP		6.78s		EMAIL ETIPHELP@ECOINTERACTIVE.COM

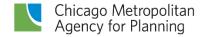


Project Information

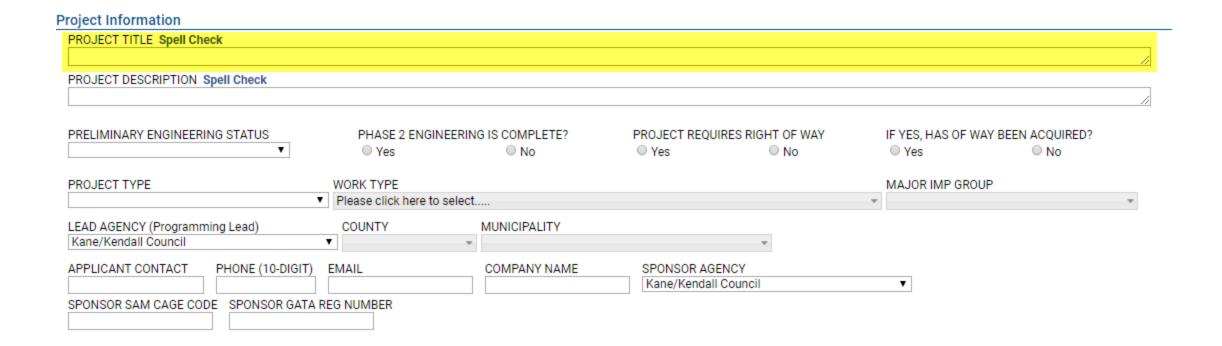


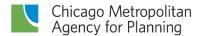
Project Information

PRELIMINARY ENGINEERING STATUS PHASE 2 ENGINEERING IS COMPLETE? PROJECT REQUIRES RIGHT OF WAY Yes NO PROJECT TYPE WORK TYPE WAJOR IMP GROUP APPLICANT CONTACT PHONE (10-DIGIT) EMAIL COMPANY NAME SPONSOR AGENCY Kane/Kendall Council SPONSOR SAM CAGE CODE SPONSOR GATA REG NUMBER WAP LINK WILL APPEAR AFTER YOU CLICK SAVE SYSTEM NEAREST CROSS STREET IS MODELING? ADD NEW LOCATION]	roject Information	
PRELIMINARY ENGINEERING STATUS PHASE 2 ENGINEERING IS COMPLETE? Yes No Yes No Yes No HAJOR IMP GROUP WORK TYPE WAJOR IMP GROUP WINICIPALITY Kane/Kendall Council WAPPLICANT CONTACT PHONE (10-DIGIT) SPONSOR SAM CAGE CODE SPONSOR GATA REG NUMBER MAP LINK WILL APPEAR AFTER YOU CLICK SAVE SYSTEM NEAREST CROSS STREET IS MODELING? WAD NEW LOCATION]	PROJECT TITLE Spell Check	
PROJECT TYPE WORK TYPE Please click here to select MUNICIPALITY Kane/Kendall Council APPLICANT CONTACT PHONE (10-DIGIT) EMAIL COMPANY NAME SPONSOR AGENCY Kane/Kendall Council * MAP LINK WILL APPEAR AFTER YOU CLICK SAVE SYSTEM NEAREST CROSS STREET IS MODELING? MAD NEW LOCATION	PROJECT DESCRIPTION Spell Check	
Please click here to select LEAD AGENCY (Programming Lead) Kane/Kendall Council APPLICANT CONTACT PHONE (10-DIGIT) EMAIL COMPANY NAME SPONSOR AGENCY Kane/Kendall Council *MAP LINK WILL APPEAR AFTER YOU CLICK SAVE SYSTEM NEAREST CROSS STREET IS MODELING? ADD NEW LOCATION]		
APPLICANT CONTACT PHONE (10-DIGIT) EMAIL COMPANY NAME SPONSOR AGENCY Kane/Kendall Council SPONSOR SAM CAGE CODE SPONSOR GATA REG NUMBER MAP LINK WILL APPEAR AFTER YOU CLICK SAVE SYSTEM NEAREST CROSS STREET IS MODELING? [ADD NEW LOCATION]		MAJOR IMP GROUP
SPONSOR SAM CAGE CODE SPONSOR GATA REG NUMBER * MAP LINK WILL APPEAR AFTER YOU CLICK SAVE SYSTEM NEAREST CROSS STREET IS MODELING? [ADD NEW LOCATION]		▼
* MAP LINK WILL APPEAR AFTER YOU CLICK SAVE SYSTEM NEAREST CROSS STREET IS MODELING? T CADD NEW LOCATION]	APPLICANT CONTACT PHONE (10-DIGIT) EMAIL COMPANY NAM	
SYSTEM NEAREST CROSS STREET IS MODELING? ADD NEW LOCATION]	SPONSOR SAM CAGE CODE SPONSOR GATA REG NUMBER	
[ADD NEW LOCATION]	* MAP LINK WILL APPEAR AFTER YOU CLICK SAVE	
OTHER PROJECT LOCATION INFORMATION	[ADD NEW LOCATION]	
	OTHER PROJECT LOCATION INFORMATION	



Project Title





Project Title

DO...

DON'T...

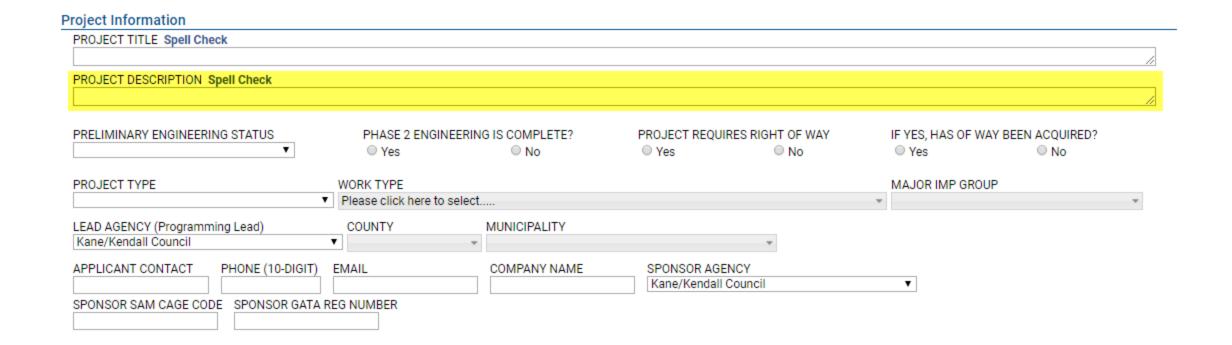
Use a public-friendly title

Use a "branded" name

Include the facility name and limits (that will match IDOT paperwork, including plan sets and agreements, and FTA grants)



Project Description





Project Description

DO...

DON'T...

Be BRIEF – less than 500 characters (you can include a longer description in the Application Workbook or as an attachment)

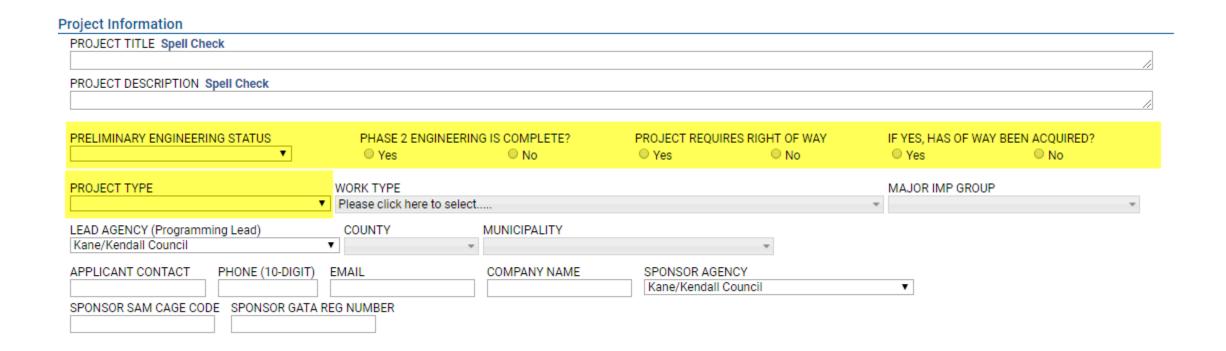
Repeat the project title

Include extra words like "This project includes..."

Include general scope, such as "resurfacing and sidewalks"

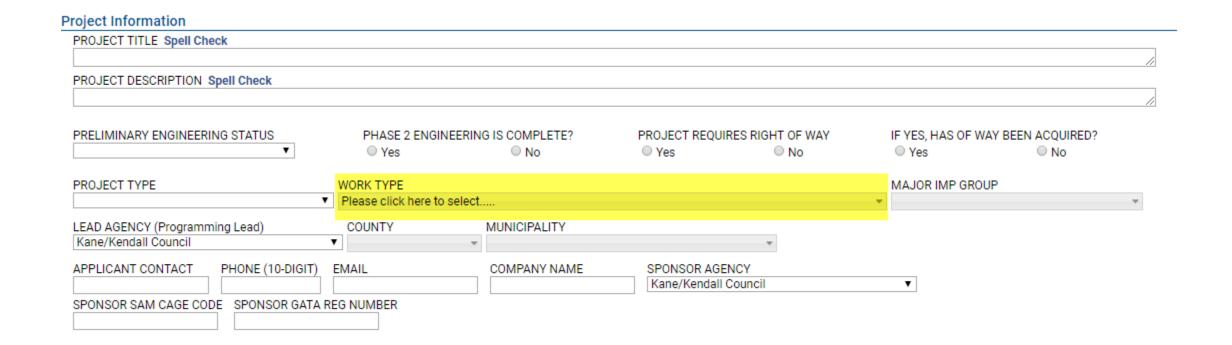


Engineering, ROW and Project Type





Work Type





Work Type


DO...

Select *every* work type that is a part of the project scope

Be aware of the exempt status of the work type(s) you are selecting DON'T...

Select work types that are inappropriate for the project mode/type

Avoid selecting Not Exempt work types just to avoid conformity



Work Type

Common Errors

Selecting a work type that is not appropriate for the type (highway vs. transit) of project

"Add lanes" vs. "Widen"

Help

Bike/Ped: Start with E-

Bridge: Start with B-

Highway: Start with A- H-, I-, S-

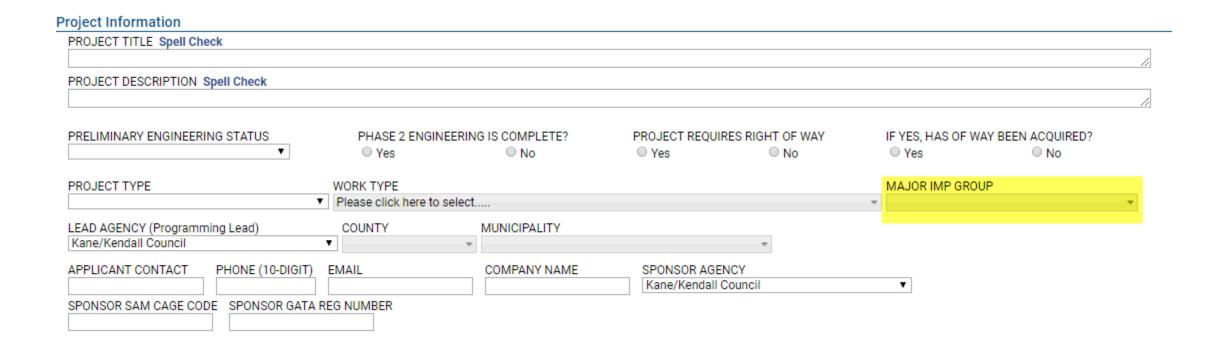
Transit: Start with C-, D-, F-, J- M-,

O-, P-, R-, T-, U-, V-, X-

See guidance document linked in eTIP User Guide



Major Imp Group





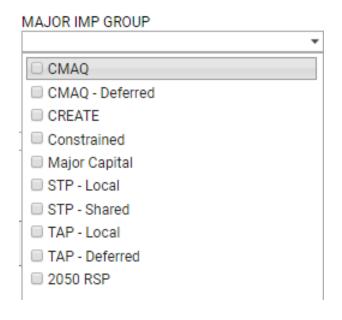
Major Imp Group

DO...

DON'T...

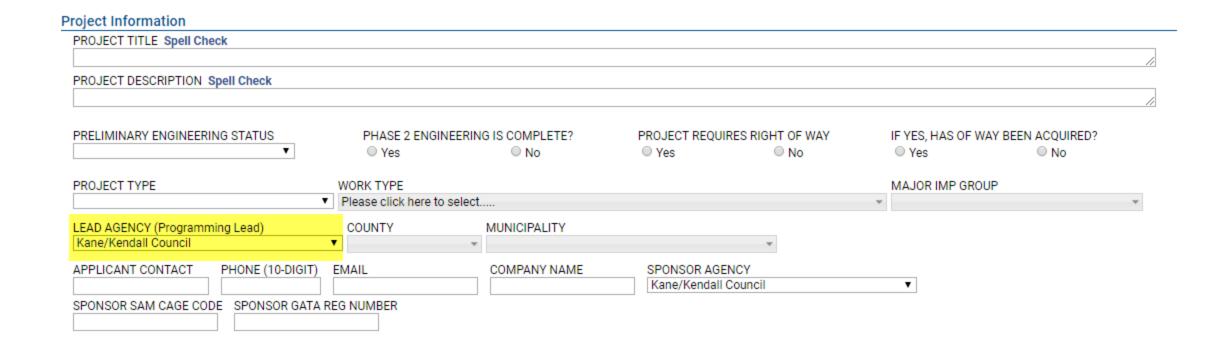
Select CMAQ, STP – Shared, and/or TAP – Local to indicate *all* sources you'd like the project to be considered for


Select any other values





Lead Agency





Lead Agency

DO...

DON'T...

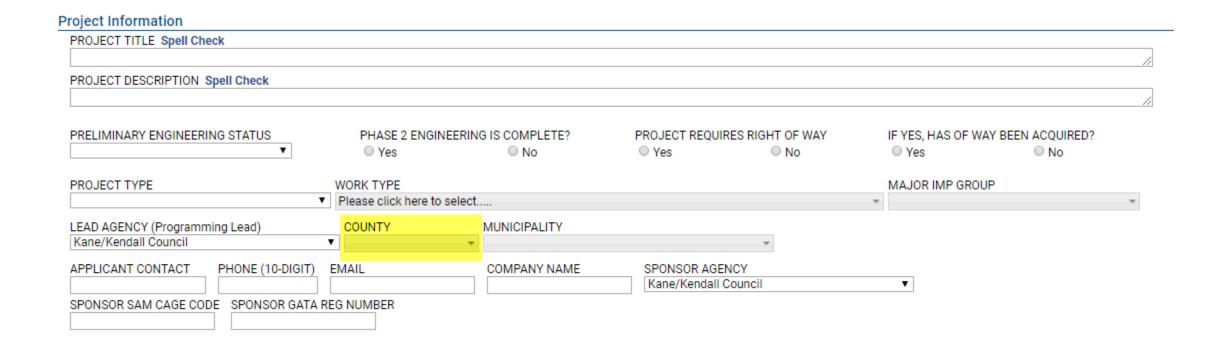
Select the agency that will be responsible for making TIP changes for the project

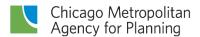
Select any other values

If you realize after saving the project for the first time that you made the wrong selection, you will have to start your application again as a new project!



County





County

DO...

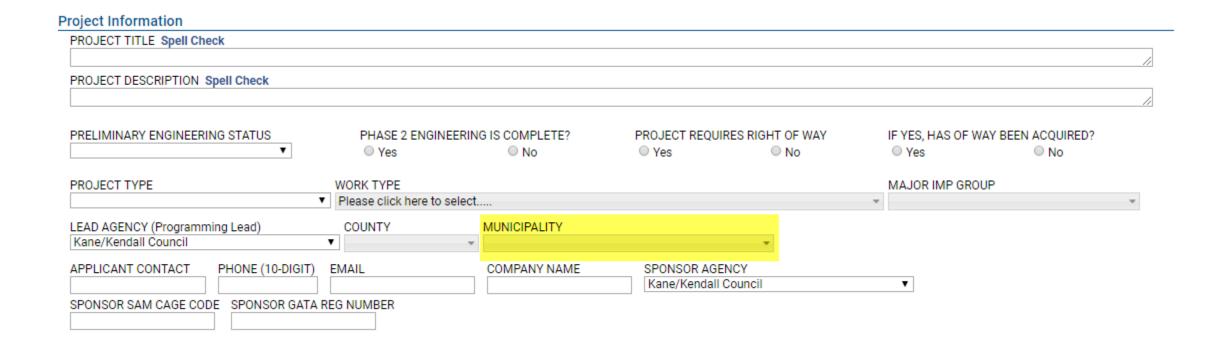
DON'T...

Select all counties in which the project is located

Select "Regionwide" unless the project is not location specific



Municipality





Municipality

DO...

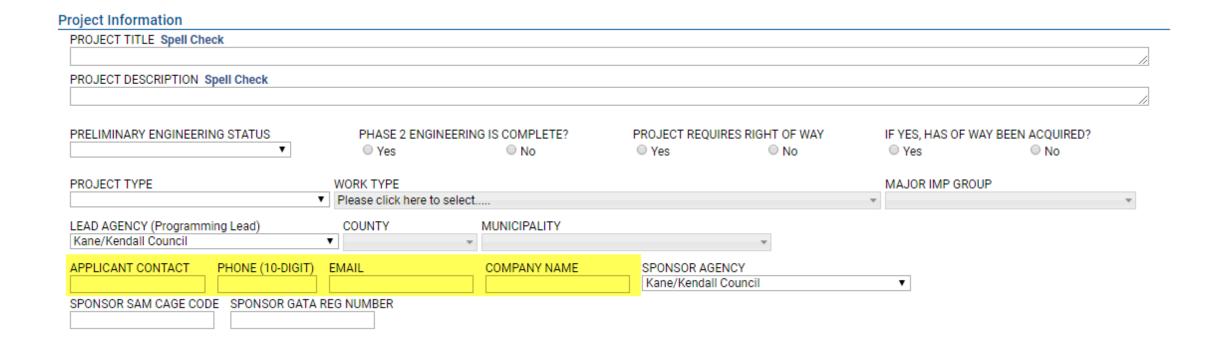
DON'T...

Select all applicable choices

Select "regionwide" or "countywide" unless the project is not location specific

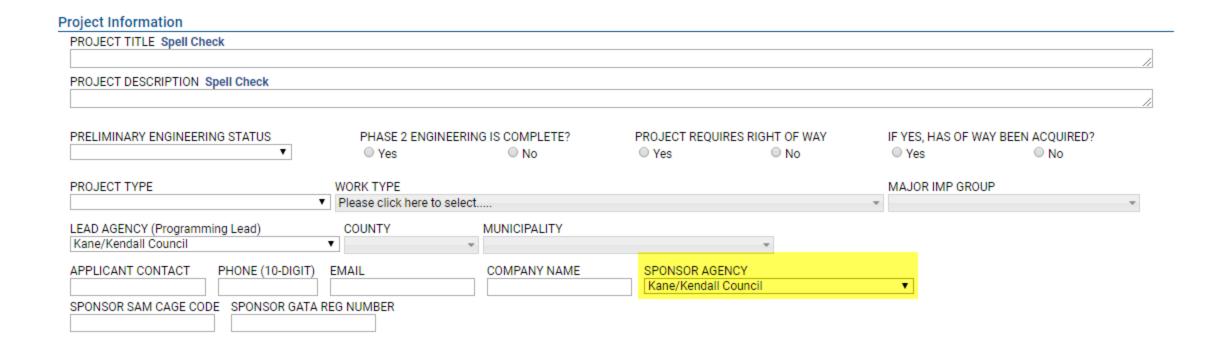


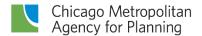
Applicant Contact





Sponsor Agency





Sponsor Agency

DO...

DON'T...

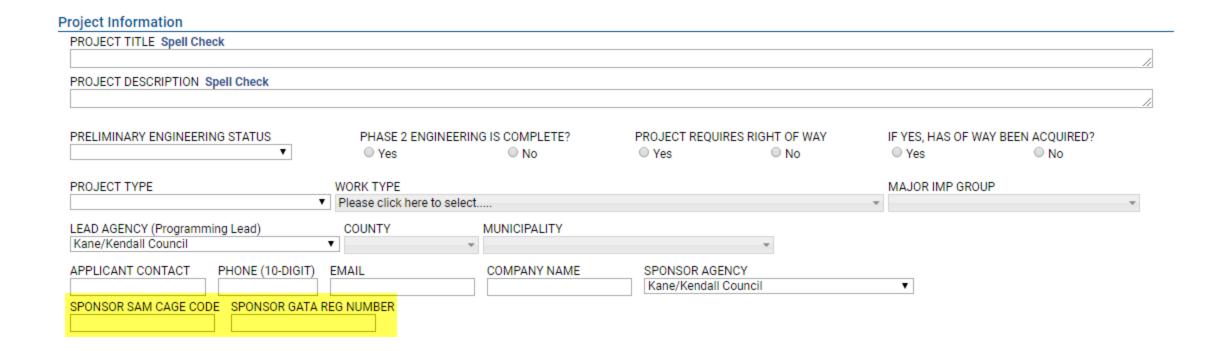
For joint applications from multiple sponsors: select the agency that will sign the IDOT or FTA paperwork

Select the subregional council as the sponsor

Provide additional partner information in the application workbook and/or attachments

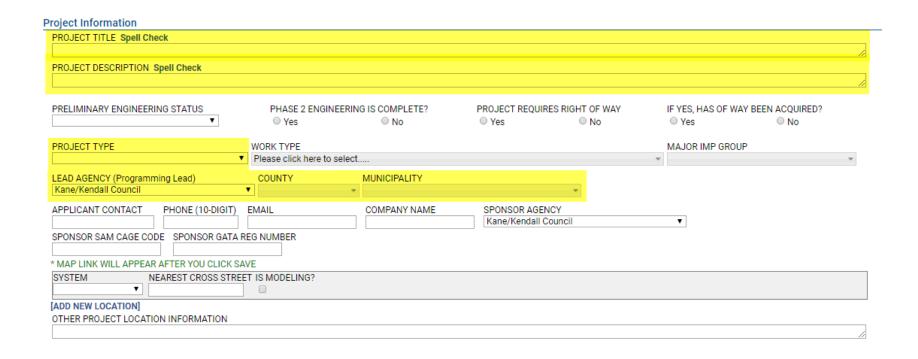


GATA





Now is a good time to save!







Location Information



Location Information

* MAP LINK WILL APP	EAR AFTER YOU CLICK SA	VE			
SYSTEM	LOCATION TYPE	TRAIL/ PATH	FROM	то	DIST MILE(S) IS MODELING?
Local Streets ▼	Trail/Path Segment ▼	'			
[REMOVE LOCATION]					
	LOCATION TYPE	LOCAL NAME OF ROUTE	BRIDGE # IS MODEL	ING?	
	Bridge ▼				
[REMOVE LOCATION]					
	LOCATION TYPE	LOCAL NAME OF ROUTE	PRIM CROSS STREET	SEC CROSS STREET	IS MODELING?
	Intersection ▼				
[REMOVE LOCATION]					
	LOCATION TYPE	LOCAL NAME OF ROUTE	NEAREST CROSS STREET	IS MODELING?	
	Point location ▼				
[ADD NEW LOCATION]	1				
OTHER PROJECT LOCATION INFORMATION					

SYSTEM	TYPE	ROUTE/LOCATION DESCRIPTION	NEAREST CROSS STREET IS MODELING?
Transit ▼	Train Station ▼		



Multiple locations

Projects will contain multiple location entries if:

- Construction will be staged
- Different work will be done in different places
- Different fund sources are used for specific scope elements
- Different model characteristics exist within the project limits (Not exempt or exempt tested projects only)



Location(s)

DO...

Include a separate line for each distinct location

- non-continuous segments
- individual intersections
- individual bridges
- transit stops/stations

DON'T...

Include individual intersections within roadway segments if the work being done is the same at all intersections, unless the overall project is "intersection improvements"



Location(s), cont'd

DO... DON'T...

Split continuous segments if construction is proposed to be staged or if different funds sources will be used for distinct segments



Location(s), cont'd

DO...

DON'T...

Check the "Is Modeling" box for locations where the # or width of through lanes will change, where traffic signals will be added or interconnected, or if there will be new spaces or a different # of commuter parking spaces as a result of the project





Funding Request



Proposed Funding Information

Y (ост-si	EPT)	FUND TYPE	ENG I	ENG II	ROW	CON	CE	TOTAL		
019	•	Local Funds	\$100,000					\$100,000		
020	•	Requested Federal	7	\$80,000				\$80,000		
020	•	Local Funds	7	\$20,000				\$20,000		
021	•	Requested Federal	7		\$160,000			\$160,000		
021	•	Local Funds	7		\$40,000			\$40,000		
022	•	Requested Federal	7			\$800,000	\$80,000	\$880,000		
022	•	Local Funds	7			\$200,000	\$20,000	\$220,000		
022	•	Local Funds	7			\$50,000	\$10,000	\$60,000		
	•		7					\$0		
		FFY 20	\$100,000	\$0	\$0	\$0	\$0	\$100,000		
		Local Fun	ds \$100,000	\$20,000	\$40,000	\$250,000	\$30,000	\$440,000		
		Requested Fede	ral \$0	\$80,000	\$160,000	\$800,000	\$80,000	\$1,040,000		
		GRAND TOTA	L \$100,000	\$100,000	\$200,000	\$1,050,000	\$110,000	\$1,560,000	•	

posed Fu	nding Information (\$0)					Prior Fund(s)	Funding History	•
FY (ост-sept)	FUND TYPE	ENG	IMP	CON	TOTAL			
•	▼				\$0			
▼	•				\$0			
	GRAND TOTAL	\$0	\$0	\$0	\$0			
								_
ESTIMATE	ED TOTAL PROJECT COST IS EQUAL TO T	TOTAL PROGRA	AMMED \$				\$0	

Proposed Funding Information

DO...

DON'T...

Select the FFY in which you are requesting to *start* each phase

Request funding for multiple phases in the same FFY

Select "Requested Federal" for the financial line(s) for which you are requesting funding

Select CMAQ, TAP-L, or STP-Shared as the fund source



Proposed Funding Information

DO... DON'T...

Include all phases of the project, including those completed in the past

Separate required local match from "over match" or non-participating costs



Separate Overmatch and Non-Participating

Y (OCT-SEPT	FUND TYPE		ENG I	ENG II	ROW	CON	CE	TOTAL	
19 🔻	Local Funds	▼	\$100,000					\$100,000	
20 •	Requested Federa	▼		\$80,000				\$80,000	
20 •	Local Funds	•		\$20,000				\$20,000	
21 •	Requested Federa	▼			\$160,000			\$160,000	
21 1	Local Funds	▼			\$40,000			\$40,000	
22	Requested Federa	▼				\$800,000	\$80,000	\$880,000	
22	Local Funds	▼				\$200,000	\$20,000	\$220,000	
22	Local Funds	▼				\$50,000	\$10,000	\$60,000	
,	1	▼						\$0	
	•				·				
		FFY 2019	\$100,000	\$0	\$0	\$0	\$0	\$100,000	
		Local Funds	\$100,000	\$20,000	\$40,000	\$250,000	\$30,000	\$440,000	
		Requested Federal	\$0	\$80,000	\$160,000	\$800,000	\$80,000	\$1,040,000	
		GRAND TOTAL	\$100,000	\$100,000	\$200,000	\$1,050,000	\$110,000	\$1,560,000	



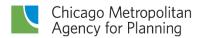
Using TDCs or TDCHs

DO...

DON'T...

Select "Trans credit <mode>" if you are requesting the use of TDCs/TDCHs as match

Forget to include the credit amount in the "Requested Federal" line



TDC/TDCH

FFY (OCT-SEPT)	FUND TYPE	ENG I	ENG II	ROW	CON	CE	TOTAL		
2020 ▼	Requested Federal ▼				\$100,000		\$100,000		
2020 ▼	Trans Credit - Local/State Hwy ▼				\$20,000		\$0		
•	▼						\$0		
	FFY 2020	\$0	\$0	\$0	\$0	\$0	\$0		
	Requested Federal	\$0	\$0	\$0	\$100,000	\$0	\$100,000		
	*Trans Credit - Local/State Hwy	\$0	\$0	\$0	\$20,000	\$0	\$20,000		
*Trans Credi	*Trans Credit is not part of YEARLY & the GRAND TOTAL								
	GRAND TOTAL	\$0	\$0	\$0	\$100,000	\$0	\$100,000		

■ ESTIMATED TOTAL PROJECT COST IS EQUAL TO TOTAL PROGRAMMED \$



Requesting different funds for different

segments

Programming Information (\$0)										Fı	unding I
FFY (OCTSEPT) FUND TYPE Section - Section A-2/B-1 - W. of Randall Roa	AC/C	ENG I	ENG II	ROW	CON	CE	TOTAL	STATE JOB#	FE		
Section - N/A Add IDs			5							Se	ctions"
Section - Section B-2 - Karen Drive to East of										-	
1 2018 ▼ IL Funds	<u> </u>	\$0			\$14,342,324			C-91-065-15		=	User G
1 2018 ▼ CMAQ	▼ ACC ▼	\$0	, -	\$0	\$1,400,000			C-91-109-17	▼ 4003		333. 3
1 2018 ▼ STP - County	▼ ACC ▼	\$0	\$0	\$0	\$2,822,377	\$0	\$2,822,377	C-91-109-17	▼ 4003	1	coioctc
2018 ▼ Local Funds	*	\$0	\$0	\$0	\$10,435,298	\$2,271,940	\$12,707,238		▼	þí	ojects i
Section - Section C1 - East of IL 31 to West of	of Sandbloom	Road Add	IDs								
2019 ▼ Local Funds	T	\$0	\$0	\$0	\$30,000,000	\$3,000,000	\$33,000,000		▼	fu	nding ir
Section - Section C2 - West of Sandbloom Re	oad to West e	dge of IL 25 in	ntersection	SECT #: 18-	00215-21-BF	R Add IDs				IGI	
2019 ▼ STP - Locally Prgmd	*	\$0	\$0	\$0	\$2,500,000	\$0	\$2,500,000	C-91-190-18	▼		or ctoro
1 2019 ▼ Local Funds	7	\$0	\$0	\$0	\$4,890,549	\$2,000,000	\$6,890,549	C-91-190-18	▼	(or stage
1 2019 ▼ STP - County	7	\$0	\$0	\$0	\$400,000	\$0	\$400,000	C-91-190-18	▼		
1 2019 ▼ IL Funds	7 7	\$0	\$0	\$0	\$12,209,451	\$0	\$12,209,451	C-91-190-18	▼	mu	ıltiple fu
Section - Section C3 - W of IL 25 intersection	to western t	erminus of D	SECT #: 18-	00215-22-C						1110	icipic ic
1 2018 ▼ Local Funds	v v	\$0	\$0	\$0	\$11,708	\$500,000	\$511,708	C-91-189-18	▼	•	v X
1 2018 ▼ IL Funds	7 7	\$0	\$0	\$0	\$5,560,842			C-91-189-18		▼	v ×
Section - Section D - East of IL 25 to IL 62	Add IDs	, , ,	,,,		. , , , , , , , , , , , , , , , , , , ,	*-					
1 2018 ▼ IL Funds	v v	\$0	\$0	\$0	\$8,129,676	\$0	\$8,129,676	C-91-066-15	▼	•	* X
2018 ▼ MFT - State Allocation	7 7	\$0		\$0					▼	▼	v ×
t •	•		•	**	7 1,12 1,12 1.0	7: 10/00	\$0		▼	▼	▼

See "Grouping
Funding by Project
Sections" in the eTIP
User Guide for
projects requesting
funding in segments
or stages or with
multiple fund sources





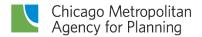
Schedule, Additional Information, and Narrative



Schedule Info
CURRENT IMPLEMENTATION STATUS OPEN TO TRAFFIC
TARGET FEDERAL AUTHORIZATIONS AND CONSTRUCTION LETTING (MONTH/YEAR) ENG I ENG II ROW CON/CE SEGMENT MTH/QTR YEAR MTH/QTR YEAR MTH/QTR YEAR MTH/QTR YEAR SCHEDULED START T AUTHORIZATIONS AND CONSTRUCTION LETTING (MONTH/YEAR) SCHEDULED START T X [ADD NEW SCHEDULE]
Project Questions
Project is split from another project. The TIP ID is
Project is a combination of multiple projects. The TIP ID(s)
Project is related to another project(s). The TIP ID(s)
☐ Includes an ITS component? Estimated total cost
☐ Includes elements to specifically address the movement of freight? Estimated total cost
Project is identified in a Pavement Management System. The adopting agency and date of adoption of that plan are
Project may influence HIGHWAY SAFETY performance targets
Project may influence TRANSIT SAFETY performance targets Project may influence TRANSIT ASSET CONDITION performance targets
Project may influence PAVEMENT CONDITION performance targets
Project may influence BRIDGE CONDITION performance targets
Project may influence TRAVEL RELIABILITY/CONGESTION performance targets
Project may influence NON-SOV TRAVEL performance targets Project may influence EMISSIONS REDUCTION performance targets
None of the questions above apply to this project None of the questions above apply to this project
Change Reason
NEW PROJECT.
NARRATIVE - GUIDANCE_Spell Check
NARRATIVE (AUTOMATE)
Save Save As Final Upload Project Documents
CONTACT CMAP 6.78s EMAIL ETIPHELP@ECOINTERACTIVE.COM

Schedule Info

Schedule Info		
CURRENT IMPLEMENTATION STATUS	OPEN TO TRAFFIC	
	T	
TARGET FEDERAL AUTHORIZATIONS AND CONSTRU	TION LETTING (MONTH/YEAR)	
ENG I ENG	ROW CON/CE SEGMENT	
MTH/QTR YEAR MTH/QTR Y	AR MTH/QTR YEAR MTH/QTR YEAR	
SCHEDULED START ▼ ▼ ▼	*	▼ X
[ADD NEW SCHEDULE]		
Schedule Info		
CURRENT IMPLEMENTATION STATUS	OPEN TO TRAFFIC	_
	T	
TARGET FTA GRANT APPLICATION(S) SUBMITTAL (N	ONTH/YEAR)	
ENG IMP	CON/CE SEGMENT	
MTH/QTR YEAR MTH/QTR Y	AR MTH/QTR YEAR	
SCHEDULED START ▼ ▼ ▼	▼ ▼ ▼ ▼ ▼	X
[ADD NEW SCHEDULE]		1



Schedule Info

DO...

DON'T...

Select the latest milestone that has been accomplished in the Current Implementation Status field Select a milestone that hasn't been accomplished yet

Select a target month/quarter and year for every phase that has not yet started



Schedule Info, cont'd

DO...

DON'T...

Provide separate targets by segment/section/stage for complex projects



Segments

TARGET FEDERAL AUTHORIZATIONS AND CONSTRUCTION LETTING (MONTH/YEAR)

	EN	IG I	El	NG II	R	OW	CON	I/CE	SEGMENT	
	MTH/QTR	YEAR	MTH/QTF	R YEAR	MTH/QTR	YEAR	MTH/QTR	YEAR		
SCHEDULED STAR	Т	•	•	•	•	•	MAR ▼	* 2017 ▼	Section A-1 - Huntley Rd to W. of Randall Road	▼ X
SCHEDULED STAR	Т	•	•	•	•	•	NOV ▼	* 2017 ▼	Section B-2 - Karen Drive to East of IL 31	▼ X
SCHEDULED STAR	Γ ▼	•		•	•	•	NOV ▼	* 2017 ▼	Section D - East of IL 25 to IL 62	▼ X
SCHEDULED STAR	Τ ▼	•	•	•	•	•	SEP ▼	2018 ▼	Section C1 - East of IL 31 to West of Sandbloom Road	▼ X
SCHEDULED STAR	Τ ▼	•		•	•	•	NOV ▼	2018 ▼	Section C3 - W of IL 25 intersection to western terminus of D	▼ X
SCHEDULED STAR	Τ ▼	•	•	•	•	•	SEP ▼	2019 ▼	Section C2 - West of Sandbloom Road to West edge of IL 25 intersection	▼ X

[ADD NEW SCHEDULE]



Project Questions

_		_		
Dra		(1)112	act.	αnc
Pro	ICLL	Out	ะอน	UHO

Project is split from another project. The TIP ID is
Project is a combination of multiple projects. The TIP ID(s)
□ Project is related to another project(s). The TIP ID(s)
☐ Includes an ITS component? Estimated total cost
■ Includes elements to specifically address the movement of freight? Estimated total cost
Project is identified in a Pavement Management System. The adopting agency and date of adoption of that plan are
□ Project may influence HIGHWAY SAFETY performance targets
☐ Project may influence TRANSIT SAFETY performance targets
☐ Project may influence TRANSIT ASSET CONDITION performance targets
☐ Project may influence PAVEMENT CONDITION performance targets
Project may influence BRIDGE CONDITION performance targets
□ Project may influence TRAVEL RELIABILITY/CONGESTION performance targets
☐ Project may influence NON-SOV TRAVEL performance targets
Project may influence EMISSIONS REDUCTION performance targets
■ None of the questions above apply to this project



Project Questions

DO...

DON'T...

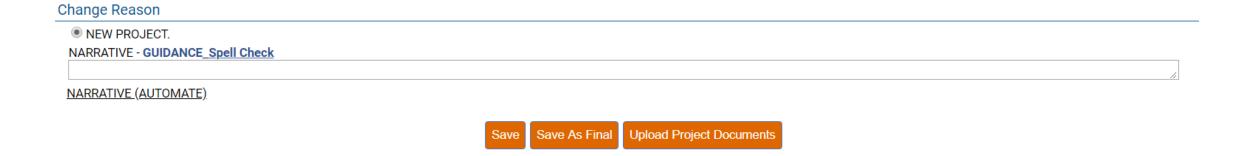
Review all questions

Forget to check "None..." if no other choices are selected

Review Performance Targets guidance in the eTIP User Guide before selecting these questions Select every performance target choice



Change Reason Narrative





Change Reason Narrative

DO...

DON'T...

Use this space to clarify responses if necessary, such as listing project partners that are not the lead sponsor

Repeat any information provided elsewhere on the form or in any attachments



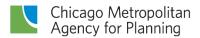


Mapping, adding IDs, and attaching documents



Project Map





Project Map

DO...

DON'T...

Zoom in to ensure all segments of the project are selected and all locations listed on the form are included in the map Select intersections along a roadway project unless there is separate/distinct work being done there

Select all features (roads, bridges, etc.) included in the project

Forget to "save" your map on the mapping page



Project IDs

Obligation	Мар	Project IDS	Documents	Amendment History		
DS - For multip	ole ids, a	dd commas fo	ollowing each II	D		
			FTA ALI CODES	S	STATE JOB # C-91-279-16	
FEDERAL PROJ # 4003736, 4003737, WXJJ747					SECT # 16-00313-00-MS	
SPONSOR ID					CMAQ ID TI09164051	
ITEP			REC TR ID		HPP ID	
CREATE ID			SEG NOTES		PROJECT WEBSITE	
						~
						<i>I</i>
	OS - For multip	OS - For multiple ids, a	OS - For multiple ids, add commas fo	PPS # SRTS ID REC TR ID	PPS # STTS ID REC TR ID	STATE JOB # C-91-279-16 SECT # I6-00313-00-MS STATE JOB SECT # SECT #



Project IDs

DO...

DON'T...

Enter any IDs that have been assigned to the project prior to application

Forget to "save" your entries on the IDs page



Documents



Upload Project	t Documents		
	Enter A Descr	iption And Then Select The Document You Want	: To Upload By Clicking On The "Choose File" Button.
Document Date	Document Description (Optional)	Document Type	Filename
			▼ Choose File No file chosen
			▼ Choose File No file chosen
			▼ Choose File No file chosen
			▼ Choose File No file chosen
			▼ Choose File No file chosen
			▼ Choose File No file chosen
		Upload Selected	



Documents

DO...

DON'T...

Attach documents one at a time for best results

Attach multiple copies of the same document (to replace a document, first delete it and then add again)

Give each document a unique name

Use the same name for any documents



Documents, cont'd


DO...

DON'T...

Use numbering in the name for sequential attachments

Attach documents over 5MB (split into multiple files if needed)

Attach documents that are available online





Submitting for TIP programmer (PL) review



Save, Save As Final, Submit

DO...

DON'T...

Save your work often

Save at least once before adding a map or attaching any documents

Click on "Save As Final" until the project has been mapped, IDs have been added, and all documents have been attached

"Save as final" only when your application is complete

Navigate away from the page without saving your work





eTIP User Guide – STP Shared Fund, CMAQ, and TAP-L Call for Projects

January 2021

Table of Contents

Introduction	
Accessing eTIP	
Account Setup and Login.	
Navigating eTIP	
Home Page	
In Progress Applications	
Contact CMAP or eTIP Help	
CFP Tools Menu	
My In Progress CFP List	
My Accepted CFP List	
My CFP List	
Create/Amend CFP Projects	
Log Out	
Viewing Projects	
Project Pages	
Header Information	
TIP Programming tab	
Obligation tab	
Map tab	
Project IDs tab	
Documents tab	
Amendment History tab	
Completing the Application Form	
Data Field Types and Data Entry Tools	
Project Information	
Project Location	
Proposed Funding Information	
Schedule Info	
Project Questions	
Change Reason	
Saving and Submitting Project Applications	
Mapping Projects.	
Uploading Project Documents	
Data Validation and Error Messages	
Data Validation Errors	
Server Errors	
Additional Resources	
Appendix A: Information for Current eTIP Users	
Home Page: CFP project status	
Project Tools: My CFP List	
Starting a New Application	
Reviewing and Submitting Applications	
System Notifications Appendix B. Sample application	
Appendix B: Sample application	






cmap.is/2023callforprojects

Kama Dobbs kdobbs@cmap.lllinois.gov

Doug Ferguson dferguson@cmap.lllinois.gov























Thank you!





